









WELCOME! COMMUNITY ADVISORY COMMITTEE MEETING #5



VIRTUAL MEETING | SEPTEMBER 26, 2022

The City of Santa Rosa is committed to creating a safe and inclusive environment free from disruption. We will not tolerate any hateful speech or actions and are well staffed to monitor that everyone is participating respectfully (or they will be removed). If necessary, we will also immediately end the meeting. If the meeting is ended, we will plan on recording another presentation without participants that will be posted on the project website.

Today's meeting is being recorded

WELCOME AND AGENDA REVIEW

CAC Meeting #5 Agenda

- 1. Call to Order and Roll Call
- 2. Welcome and Agenda Review
- 3. Project Team Updates and Reports
- 4. Scheduled Items: Preferred Alternative and Community Engagement
 - Preferred Alternative
 - Community Engagement Event Set #3
 - Next Steps
- 5. Adjournment

Project Team

City Staff

Amy Lyle, Supervising Planner

Beatriz Guerrero Auna, Equity and Public Health Planner

Jandon Briscoe, City Planner Trainee

Kevin King, Communications Coordinator

Consultants

Noé Noyola, MIG

Dan Amsden, MIG

Ana Padilla, MIG

Charlie Knox, PlaceWorks

Andrea Howard, PlaceWorks

CAC Members

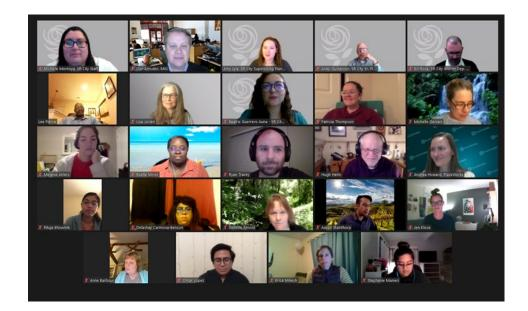
Ali Soto Ana Stevens Andres Vigil Anne Barbour Annette Arnold Delashay Carmona Benson Erica Mikesh Evette Minor James Pedgrift Jen Klose Jennifer Kujala Kevin Anderson

Lee Pierce Lisa Joslen Melanie Ahlers Michael Cook Michelle Sepulveda Omar Lopez Patricia Thompson Rituja Bhowmik Ryan Tracey Stephanie Manieri Steven Spillman

Community Advisory Committee: Role and Commitment

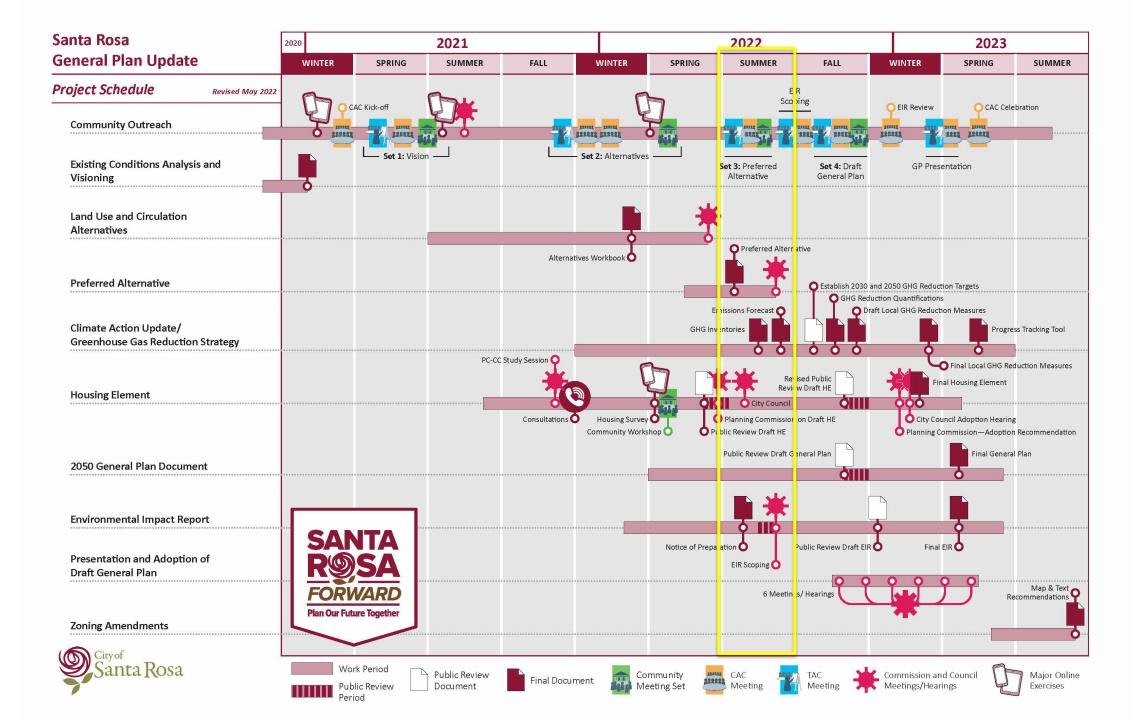
The CAC is a key part of the community engagement strategy. As a member, your role is to:

- be a community-based liaison assisting City staff to reach out to the greater community, and
- help clarify policy ideas and messaging.



Goals for Tonight's CAC Discussion

- Ask questions about the Santa Rosa Forward process and the development of the Preferred Alternative.
- Provide initial reactions to the Preferred Alternative and any suggestions on how the concepts can be clarified or messaged.
- Provide your thoughts and feedback on the community engagement process.
- Confirm understanding of CAC members' roles in obtaining community input.



2050 General Plan Vision Statement

Santa Rosa is a diverse, equitable, and sustainable community built on civic engagement that empowers everyone to provide and support equal and affordable opportunities to obtain good housing, education and jobs; to enjoy vibrant cultural events and arts; and to live healthy lives in resilient neighborhoods that adapt to social and environmental change.



Milestone Reports



Preferred Alternatives Process



Phase Milestones

- Preferred Alternative Summary (September 2022)
- Community Discussions: Preferred Alternative (September - October 2022)
- Online Community Survey: Preferred Alternative (September - October 2022)
- Planning Commission and City Council Study Session (Fall 2022)

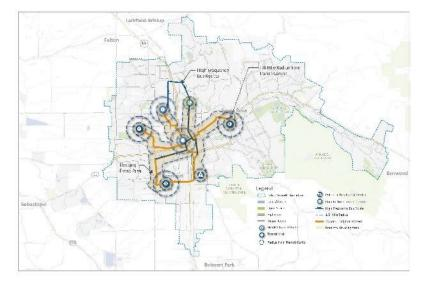
Summary of Major Themes and Feedback **Alternatives Comparison**

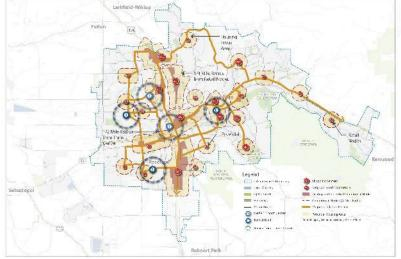
Strong majority of respondents favored Alternatives 1 and 2 (with Alternative 2 being slightly more favored).

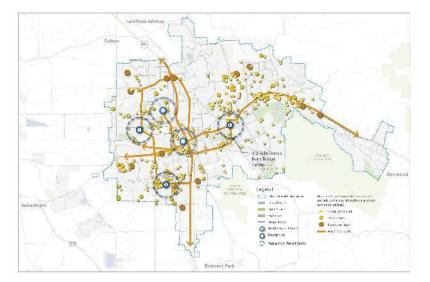


Alternative 2 Neighborhood Main Streets

Alternative 3 Distributed Housing









Santa Rosa General Plan Update Preferred Alternative Summary

Economics and Housing



KEY FEATURES OF THE PREFERRED ALTERNATIVE

Santa Rosa is a **city of neighborhoods**, each with its own unique character and hub for goods and services, complemented by a full-service Downtown.

New housing is focused in Downtown, around neighborhood shopping centers, and along key corridors.

Most residents have **safe access** to places that meet their daily needs, including grocery stores, parks, and small office and retail services. These businesses offer more jobs throughout the city.

Downtown Santa Rosa is enhanced and bolstered as a **vibrant urban core** with amenities that attract visitors and serve residents through implementation of the Downtown Station Area Specific Plan.

Downtown development supports local businesses and attracts well-established companies that serve as economic anchors and cluster knowledge-based businesses and job. Job and business growth is concentrated in locations with convenient multi-modal access for the local and regional labor force, and industrial districts continue to provide convenient goods movement options for businesses.

As many as **24,000 new homes** are built in Santa Rosa by 2050, supporting approximately **650,000 square feet of new community-serving retail**, in addition to new dining and personal service businesses.

Regional demand supports up to 2 million square feet of new office and 1 million square feet of new industrial development, primarily in south Santa Rosa, Downtown, and along Highway 101.

Commercial growth potential could support **8,500 new jobs**: 1,500 new jobs in both retail and industrial and 5,500 office jobs.

Increased residential density drives resident-serving business growth, including retail, dining, and personal services, in **neighborhood centers and along key corridors** in all corners of the city.

NEW GOALS



司

Continue to distribute housing accessible to low- and very lowincome households across the city.

Ensure new growth and

development is resilient to

economic cycles and forces.



Facilitate future annexations with a thoughtfully designed and transparent strategy. VISUALIZING THE CONCEPTS





Areas of Change



Mixed Use Corridor

Legend Urban Growth Boundary Lakes/Greeks Highways SMART Transit Center SMART Rail Line () Transit Hub 🕜 Transit Mall Transit Park-and-Ride 1 AN NADEL Key Features Areas of Change D Fau Montromety Villar Prancis co Avenue (3) Rosewood Village Wh Street Chride Bennett Velles Markey Center and Lance Dri Flaming Cente Santa Rosa Mari learn Corrid West Collage No. (A) Roseland 5 Story Paint C Areas of Change are areas where the City will focus efforts on addressin







New Industrial Development

2 Efficient and Sustainable Development



Legend

Urban Growth Boundary
Lakes/Creeks
Highways
Maior Roads-

SMART Transit Center

SMART Rail Line

Transit Hub
 Transit Mall
 Transit Park-and-Ride

ANNADEL

100 Improved Pedestrian and Bicycle Connections

New or Widened Auto Overpass (including pedestrian and bicycle enhancements)

New Pedestrian and Bicycle Rail Crossing

High Frequency Bus Route (10-15 minute headways)

Key Features

Roadway Widening

Vehicle Lane Reduction

---- New Minor Roads

• KEY FEATURES OF THE PREFERRED ALTERNATIVE

The updated General Plan will include enhancements to the transportation network to **manage transportation demand** and **reduce vehicle miles traveled** by improving connectivity and reducing dependence on single-occupant private vehicles, including to access the city's priority development areas (PDAs)—Mendocino Avenue/Santa Rosa Avenue Corridor, North Santa Rosa Station, Downtown Station Area, Sebastopol Road Corridor, Roseland, and Santa Rosa Avenue—SMART stations, and neighborhood shopping centers.

East-west connections for **walking and biking and transit are improved**, and first/last mile links to SMART Corridor are emphasized. The **transit system expands** and operates longer hours, more frequently, and serves more destinations and communities to support travel alternatives for everyone in Santa Rosa.

Evacuation is a priority consideration in all transportation network-related planning (wildfire, earthquake, flood, and other related hazards).

Growth potential accommodated in the land use diagram does not exceed the City's capacity to meet the community's water needs through the General Plan horizon.

VISUALIZING THE CONCEPTS





Vehicle Lane Reduction



Pedestrian and Bicycle Connections







Protected Bicycle Lanes



Cycle Track



Improved Pedestrian Crosswalks

NEW GOALS



Achieve carbon neutrality by 2030.



Improve infrastructure, linkages, and access to transit and active modes of transportation to better meet daily commuting needs and limit greenhouse

gas emissions.



Provide the highest-quality City services including transit, utilities, infrastructure, parks and recreation, and more—and ensure accessibility to everyone in Santa Rosa.



What does "sustainable" mean for Santa Rosa? Practices and behaviors that meet the needs of the present without compromising the ability of future generations to meet their own needs.



KEY FEATURES OF THE PREFERRED ALTERNATIVE

Development in the wildland urban interface (WUI) is limited to what is currently allowed and resilience in the WUI improves with time.

East Highway 12 expansion improves evacuation capacity during wildfire and other hazard events. Enhancements to other key roadways in the evacuation network, including enabling wrong-way travel, support increased capacity in emergency scenarios.

Transit system enhancements support the evacuation needs of zero vehicle households.

PROPOSED NEW GOALS



Fortify the community, especially equity priority communities, against wildfires, earthquakes, floods, and other hazards and facilitate recovery from future hazard events through comprehensive planning in advance.



Support the potential managed retreat from the highest fire risk areas.



Institute new building standards in areas highly vulnerable to hazards, such as wildfire and earthquake, to minimize the impact of a hazard event.







Microgrid System



Creek Restoration



Earthquake Safe Buildings



Resilience Hub

- Major Roads-

AN NADEL

Key Features Flooding Hazards

Wildfire Hazards Wildlife-Urban Interface (WUI)

Earthquake Hazards Violent Shaking Zone

100-Year Flood Zone

500-Year Flood Zone

4 Equity and Health



KEY FEATURES **OF THE PREFERRED ALTERNATIVE**

Equity priority communities have safe, comfortable, and convenient walking or wheeling (including bike, stroller, and wheelchair) access to full-service markets and fresh foods, outdoor active and passive recreation, and a robust active transportation network.

New housing for equity priority communities is thoughtfully designed, emphasizes visitability (easy access for seniors and people with disabilities), and is located to avoid exposure to environmental threats. Residential growth is set back a minimum of 500 feet from Highways 101 and 12 to avoid exposure to particulate matter from these roadways.

Gaps in the sidewalks and pedestrian network are eliminated in equity priority communities.

People of all ages and abilities have barrierfree access to essential goods and services, and neighborhoods support aging in place.

VISUALIZING THE CONCEPTS





Park Amenities



Community Center/

Event Space

Affordable Housing

Fresh Food Access

Complete Sidewalk Network

13

NEW GOALS




Make lifelong learning opportunities and safe spaces to gather and recreate equitably accessible to everyone.



Remove barriers to and incentivize small-scale, urban agriculture to expand economic opportunity to community members and access to healthy foods.

6

Prioritize funding for services, amenities, and infrastructure in equity priority communities.



Ser.



Bring art, cultural resources and activities,

Recognize and reconcile historic and

racial and socioeconomic segregation.

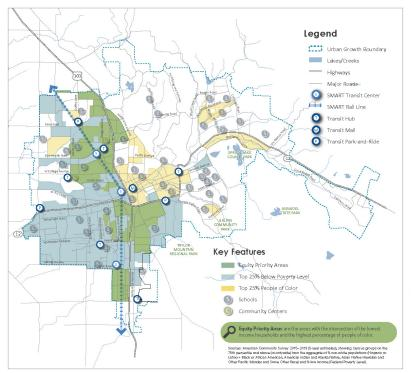
Engage a diverse and wide range of

residents, in city decision-making.

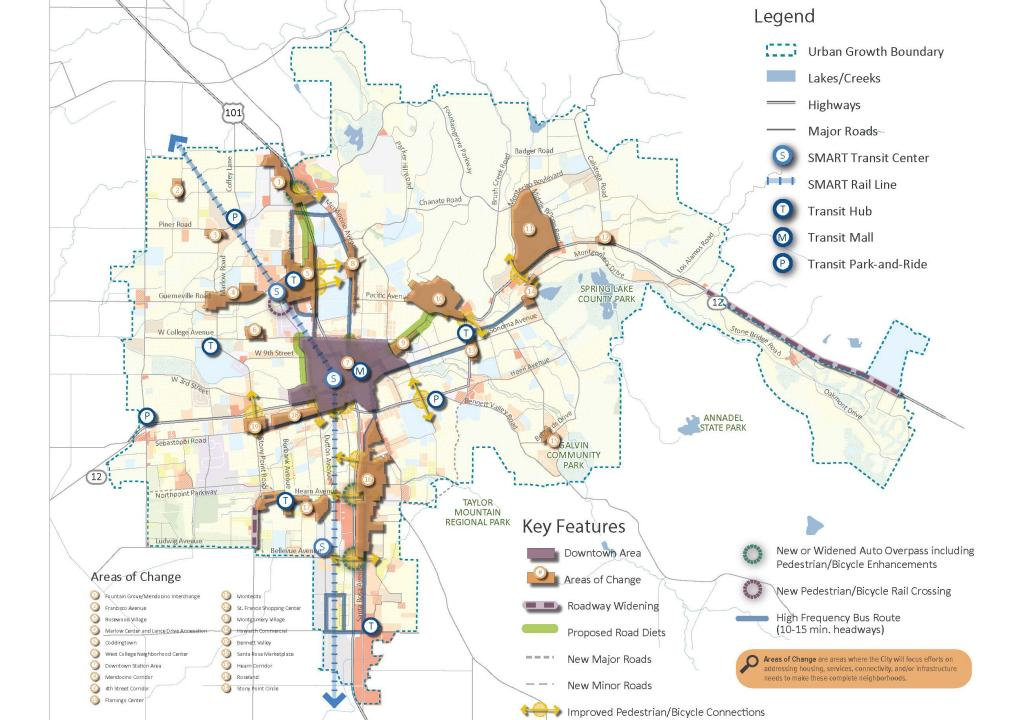
opinions, representative of Santa Rosa

existing land-use patterns that perpetuate

historic assets, and live music to all neighborhoods, accessible to everyone.



PREFERRED ALTERNATIVE SANTA ROSA FORWARD




COMMUNITY ENGAGEMENT EVENT SET #3

Goals for this Community Event Set

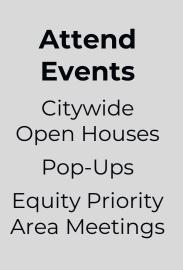


CAC Member Roles and Activities



Phone Calls Emails Social Media Networking Texts WhatsApp

÷





Hold Mini-Workshops Present to Groups

Participate!

Don't forget that you are also a Santa Rosan and can participate as available.

Engagement Activities

- Interactive Online Survey
- Two Bilingual Community Open Houses (October 12th and 15th)
- Community Organization Mini-Workshops (likely part of regularly scheduled meetings)
- Equity Priority Community Sessions (interviews, focus groups, meetings, pop-ups, etc.)

- Youth Engagement Activities
- City Board and Commission Meetings
- Planning Commission and City Council Study Session


CAC Toolkit


The toolkit is currently under development and will be distributed to CAC members on **September 26th**. It will include the following key items.

Project Overview Sheet



Preferred Alternative Summary

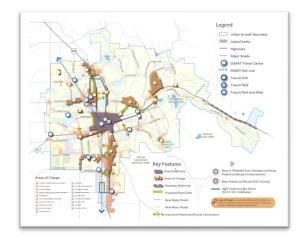




Workshop

Instructions

Online Preferred Alternative Survey



CAC DISCUSSION

Provide your thoughts and feedback on the **community engagement process**.

Confirm **CAC members' roles** in reaching out to the community and obtaining community input.

PUBLIC COMMENT

Next Steps

- The Project Team will provide Engagement Toolkits to each CAC member. Please contact the Project Team if you have any questions or need help coordinating meetings.
- The City will be hosting two Open Houses—help us get the word out to the community:
 - Open House #1: Wednesday, October 12, 3:00 PM 7:00 PM Sonoma County Central Library, 211 E Street, Santa Rosa
 - Open House #2: Saturday, October 15, 10:00 AM 2:00 PM Lighthouse Church, 920 Bennett Valley Road, Santa Rosa